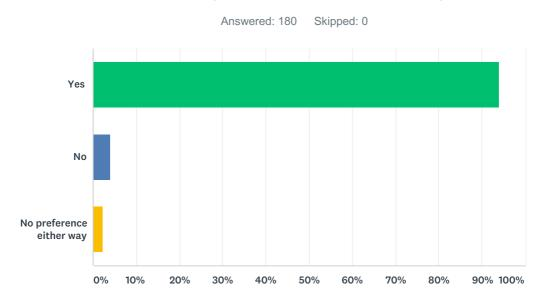
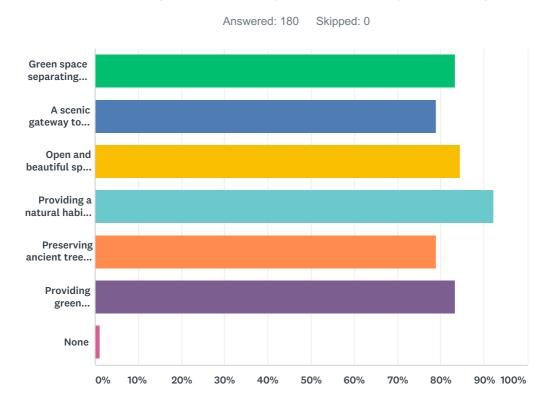
Q1 Do you support the preservation of the Special Landscape Area surrounding Pannal and Burn Bridge?



| ANSWER CHOICES | RESPONSES | |
|--------------------------|-----------|-----|
| Yes | 93.89% | 169 |
| No | 3.89% | 7 |
| No preference either way | 2.22% | 4 |
| TOTAL | | 180 |

Q2 What do you see as the main benefits of our Special Landscape Area? (tick as many options as you want)



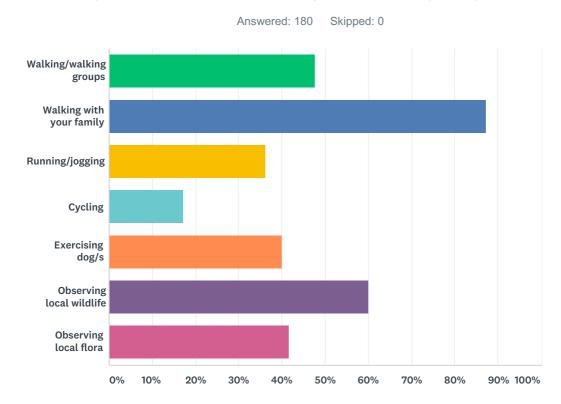
| ANSWER CHOICES | RESPONS | SES |
|---|---------|-----|
| Green space separating Pannal and Burnbridge to Harrogate town | 83.33% | 150 |
| A scenic gateway to Harrogate | 78.89% | 142 |
| Open and beautiful space for recreation | 84.44% | 152 |
| Providing a natural habitat for a wide range of wildlife | 92.22% | 166 |
| Preserving ancient trees, shrubs and woodland | 78.89% | 142 |
| Providing green infrastructure for flood resilience through natural absorption of rainwater and run off | 83.33% | 150 |
| None | 1.11% | 2 |
| Total Respondents: 180 | | |

| # | OTHER (PLEASE SPECIFY) | DATE |
|---|--|--------------------|
| 1 | Space to walk and run mu dog | 4/4/2018 2:58 PM |
| 2 | Productive farmland, vegetation that absorbs CO2, a vital wildlife corridor. | 3/15/2018 12:38 AM |
| 3 | A place to appreciate our natural environment and to de stress after a heavy work day/week | 3/14/2018 10:32 PM |
| 4 | Featuring the unique geology and landform of (1) the Harrogate Anticline (Southern and Central sections) and (2) several groundwater aquifer systems and springs (including a large part of the historical spa town source). | 3/14/2018 6:25 PM |
| 5 | Retaining village atmosphere and community spirit | 3/14/2018 12:19 PM |
| 6 | Wonderful area for walking, cycling and horse riding | 3/14/2018 10:57 AM |
| 7 | The view across to the viaduct is one I always point out to visitors who travel from Leeds as 'we are nearly there (home) see that beautiful viaduct' | 3/14/2018 8:26 AM |
| 8 | Teaching our children that it is important to look after the environment. Once it's damaged, it is often irreparable damage. | 3/13/2018 5:40 PM |

Historic Vista since building of St Roberts Church of Crimple Valley

3 / 10

Q3 If you use our Special Landscape Area for recreation, please tick what you use the space for (tick as many as you want)



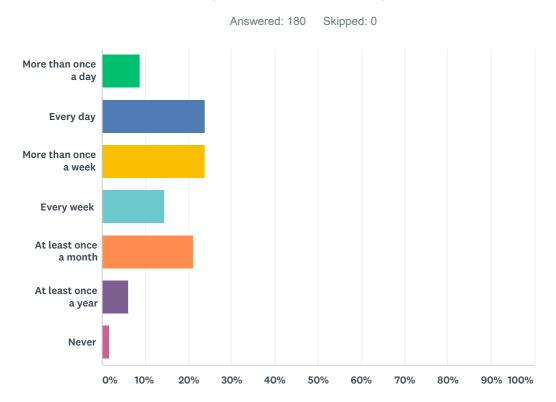
| ANSWER CHOICES | RESPONSES | |
|--------------------------|-----------|-----|
| Walking/walking groups | 47.78% | 86 |
| Walking with your family | 87.22% | 157 |
| Running/jogging | 36.11% | 65 |
| Cycling | 17.22% | 31 |
| Exercising dog/s | 40.00% | 72 |
| Observing local wildlife | 60.00% | 108 |
| Observing local flora | 41.67% | 75 |
| Total Respondents: 180 | | |

| # | OTHER (PLEASE SPECIFY) | DATE |
|----|--|--------------------|
| 1 | Would of liked to use it to watch rugby | 4/5/2018 7:18 AM |
| 2 | Photographing and drawing/painting this beautiful landscape | 3/16/2018 12:32 PM |
| 3 | Enjoying the veiws of the built heritage | 3/16/2018 10:35 AM |
| 4 | Dont use it | 3/16/2018 7:54 AM |
| 5 | Don't use it but appreciate it driving down the A61 | 3/15/2018 3:02 PM |
| 6 | Exploring the natural environment with children and young people (Brownies & Guides) | 3/14/2018 3:34 PM |
| 7 | I don't really. I just want it preserved for people who do | 3/14/2018 2:16 PM |
| 8 | No longer live there but it needs to be preserved | 3/14/2018 8:21 AM |
| 9 | Just enjoy the views of this special landscape whether i'm walking through field or driving into Harrogate. I also cycle a lot locally & have concerns about the increased traffic flow in the area. | 3/13/2018 5:37 PM |
| 10 | Sledging . | 3/13/2018 5:23 PM |

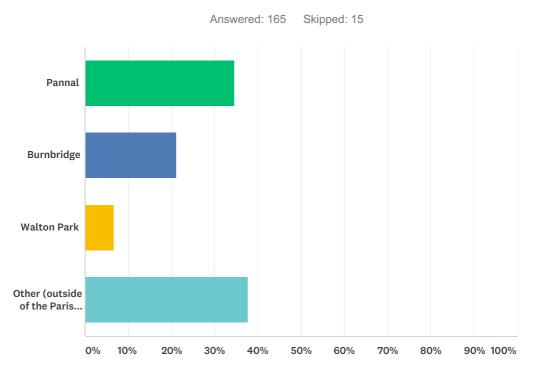
4 / 10

SurveyMonkey

Q4 How often, on average, do you use our Special Landscape area (select one option)



| ANSWER CHOICES | RESPONSES | |
|-----------------------|-----------|-----|
| More than once a day | 8.89% | 16 |
| Every day | 23.89% | 43 |
| More than once a week | 23.89% | 43 |
| Every week | 14.44% | 26 |
| At least once a month | 21.11% | 38 |
| At least once a year | 6.11% | 11 |
| Never | 1.67% | 3 |
| TOTAL | | 180 |



Q5 Where do you live?

| ANSWER CHOICES | RESPONSES | |
|--|-----------|-----|
| Pannal | 34.55% | 57 |
| Burnbridge | 21.21% | 35 |
| Walton Park | 6.67% | 11 |
| Other (outside of the Parish - please specify below) | 37.58% | 62 |
| TOTAL | | 165 |

| # | OUTSIDE OF THE PARISH PLEASE SPECIFY | DATE |
|----|--|--------------------|
| 1 | Harlow | 4/17/2018 6:18 PM |
| 2 | Off leeds road | 4/12/2018 4:16 PM |
| 3 | Duchy but lived in Pannal for 25 years | 4/12/2018 4:16 PM |
| 4 | Harrogate | 4/12/2018 3:16 PM |
| 5 | Harrogate | 4/12/2018 3:15 PM |
| 6 | Almsford Oval | 4/12/2018 1:20 PM |
| 7 | Near the Stray | 4/12/2018 1:17 PM |
| 8 | Leadhall avenue | 4/9/2018 9:21 PM |
| 9 | top of almsford bank | 4/5/2018 12:39 PM |
| 10 | North Leeds | 4/5/2018 7:18 AM |
| 11 | Near the stray. Wheatlands grove | 4/4/2018 7:20 PM |
| 12 | Almsford Avenue | 3/30/2018 8:40 AM |
| 13 | Oatland | 3/18/2018 11:18 PM |
| 14 | follifoot | 3/18/2018 8:23 AM |
| 15 | Glasshouses but used to commute using this route every day for many years. | 3/17/2018 5:19 PM |
| 16 | Fulwith - but technically in Pannal for council purposes | 3/17/2018 2:58 PM |

Harrogate's Special Landscape Area - Pannal and Burn Bridge

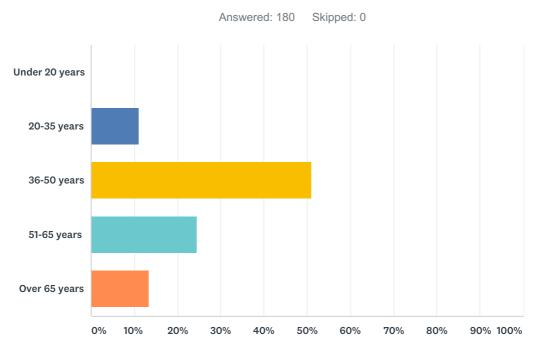
SurveyMonkey

| 17 | Pannal Ward Harrogate | 3/17/2018 12:12 AM |
|----|---|--------------------|
| 18 | Harrogate,saints area | 3/16/2018 11:54 PM |
| 9 | Harlow Hill | 3/16/2018 11:49 PM |
| 0 | Fulwith Road | 3/16/2018 9:05 PM |
| 1 | Knaresborough | 3/15/2018 8:09 PM |
| 2 | Leeds Rd Harrogate | 3/15/2018 4:13 PM |
| 3 | Harrogate | 3/15/2018 3:02 PM |
| 4 | Harlow Hill but from Pannal | 3/15/2018 8:30 AM |
| 5 | Oatlands | 3/15/2018 8:17 AM |
| 6 | Central harrogate | 3/15/2018 8:07 AM |
| 7 | Starbeck | 3/15/2018 7:25 AM |
| 8 | Harrogate | 3/15/2018 12:10 AM |
| 9 | Harrogate | 3/14/2018 11:25 PM |
| 0 | Stone Rings | 3/14/2018 11:17 PM |
| 1 | Harrogate | 3/14/2018 11:00 PM |
| 2 | Fulwith Road, harrogate | 3/14/2018 10:33 PM |
| 3 | Green Lane Harrogate | 3/14/2018 10:32 PM |
| 4 | ALMSFORDS | 3/14/2018 10:16 PM |
| 5 | Harrogate | 3/14/2018 10:15 PM |
| 6 | Pannal Ash | 3/14/2018 9:42 PM |
| 7 | Leeds Road Harrogate | 3/14/2018 9:42 PM |
| 8 | On the saints Hookstone wood area | 3/14/2018 9:35 PM |
| 9 | Harrogate | 3/14/2018 9:27 PM |
| 0 | town centre | 3/14/2018 9:00 PM |
| 1 | HG2 | 3/14/2018 3:34 PM |
| 2 | Hampsthwaite | 3/14/2018 2:49 PM |
| 3 | Harrogate | 3/14/2018 2:41 PM |
| 4 | Otley road | 3/14/2018 2:16 PM |
| 5 | Mallinson estate | 3/14/2018 2:09 PM |
| 6 | Stainburn | 3/14/2018 11:16 AM |
| 7 | Harlow Hill | 3/14/2018 9:32 AM |
| 8 | Starbeck | 3/14/2018 8:33 AM |
| 9 | Oatlands | 3/14/2018 8:26 AM |
| 0 | Near Granby | 3/14/2018 8:21 AM |
| 1 | Leadhall Iane | 3/14/2018 7:55 AM |
| 2 | Hookstone Road area. | 3/14/2018 1:24 AM |
| 53 | I live off Leeds road near st Georges roundabout , but often walk to school via this area to get my children from Pannal school | 3/14/2018 1:10 AM |
| 54 | Firs Crescent | 3/13/2018 11:02 PM |
| 5 | Oatlands | 3/13/2018 10:44 PM |
| 6 | Firs Crescent, Harrogate | 3/13/2018 10:14 PM |
| 7 | Harrogate | 3/13/2018 9:27 PM |
| 8 | Leadhall Lane | 3/13/2018 9:06 PM |
| 0 | | |

Harrogate's Special Landscape Area - Pannal and Burn Bridge

SurveyMonkey

| 60 | Harrogate town | 3/13/2018 7:42 PM |
|----|---|-------------------|
| 61 | Rossett area | 3/13/2018 7:32 PM |
| 62 | Oatlands | 3/13/2018 7:16 PM |
| 63 | Hampsthwaite | 3/13/2018 6:23 PM |
| 64 | Harrogate | 3/13/2018 6:02 PM |
| 65 | Rossett Green Lane, Harrogate | 3/13/2018 5:56 PM |
| 66 | Pannal Ash Drive | 3/13/2018 5:43 PM |
| 67 | Leadhall View | 3/13/2018 5:42 PM |
| 68 | Yew Tree Lane | 3/13/2018 5:01 PM |
| 69 | Harrogate | 3/13/2018 4:54 PM |
| 70 | Firs Crescent. | 3/13/2018 4:10 PM |
| 71 | Walton Park is Pannal, but that seems to be forgotten sometimes. Time to reintegrate into the village | 3/13/2018 3:43 PM |
| 72 | SPOFFORTH | 3/13/2018 3:43 PM |
| 73 | Beckwithshaw burn bridge end | 3/13/2018 3:29 PM |
| 74 | Stone Rings Close - we back onto the Special Landscape Area and the Ringway Footpath | 3/13/2018 3:26 PM |
| | | |



Q6 Are you aged:

| ANSWER CHOICES | RESPONSES | |
|----------------|-----------|-----|
| Under 20 years | 0.00% | 0 |
| 20-35 years | 11.11% | 20 |
| 36-50 years | 51.11% | 92 |
| 51-65 years | 24.44% | 44 |
| Over 65 years | 13.33% | 24 |
| TOTAL | | 180 |